

SHS & SIS FACILITY YEAR OF LOS F: INDEX MAP

SERIES INFORMATION

SHS and SIS facility "Year of LOS F" indicates the year when a state roadway is expected to reach LOS F if no roadway improvements are completed beyond 2014. This information helps identify future roadway capacity needs and funding implications. Year of LOS F is determined by comparing AADT interpolated between 2014 and 2040 with LOS E service volume thresholds under 2014 conditions.

Notes:

1. The maps are intended for planning purposes only.

2. This data is accurate up to date of production.

3. Map inset framework is kept consistent with other map series. This results in several "empty" insets of each county since year of LOS F analysis covers SHS and SIS only.

Data Source:

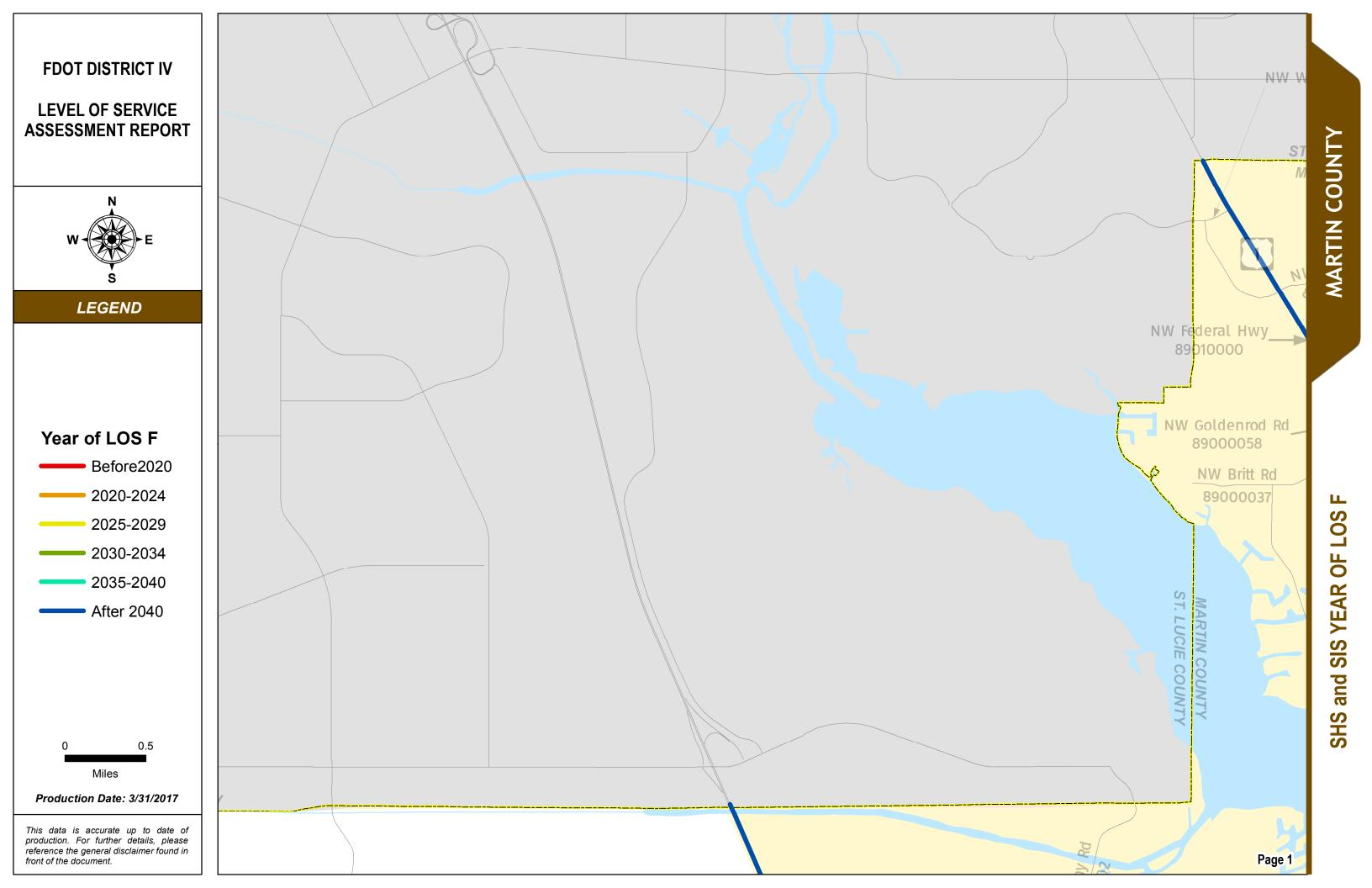
CONTACT

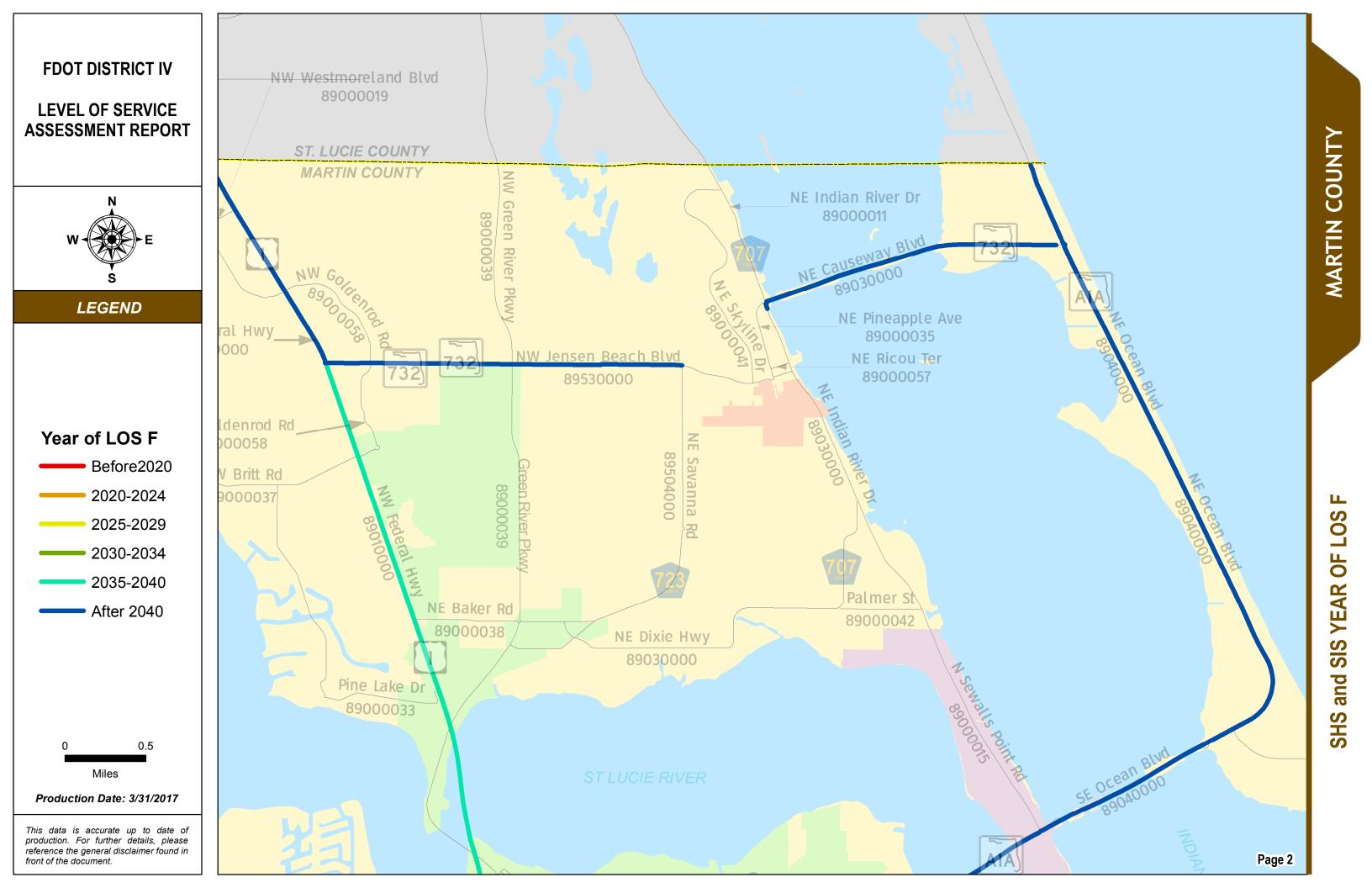
INFORMATION

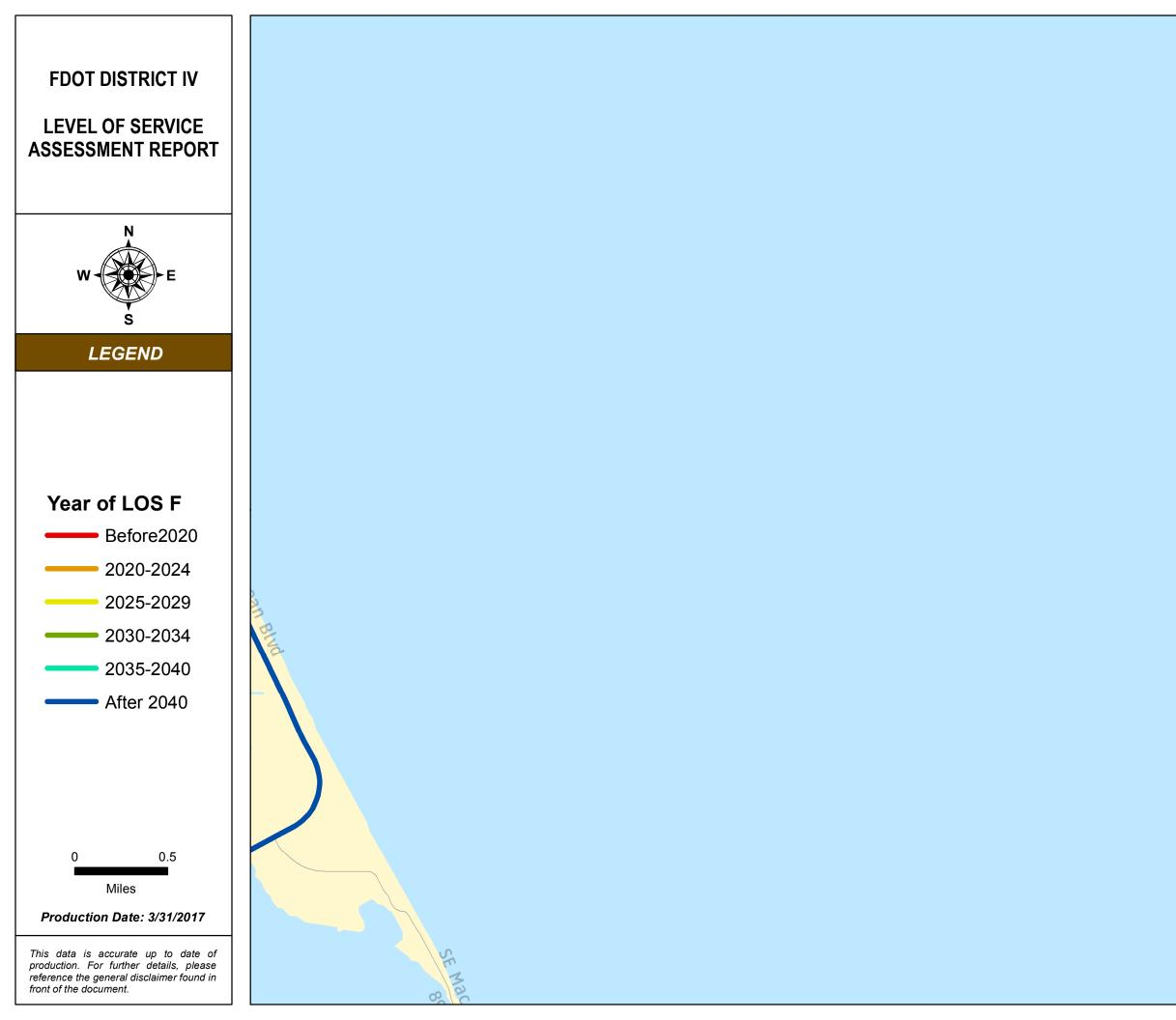
Shi-Chiang Li

Chon Wong

- 1. FDOT Annual LOS reporting, July 2015.
- 2. Southeast Florida Regional Planning Model 7 Analyst version, April 2016.
- 3. Treasure Coast Regional Planning Model 4 Analyst version, April 2016.
- 4. Selected PD&E studies as completed for or by FDOT D4 staff, within the last 5 years.
- 5. Base map is developed and maintained by the FDOT Transportation Statistics (TranStat) Office.










LL.

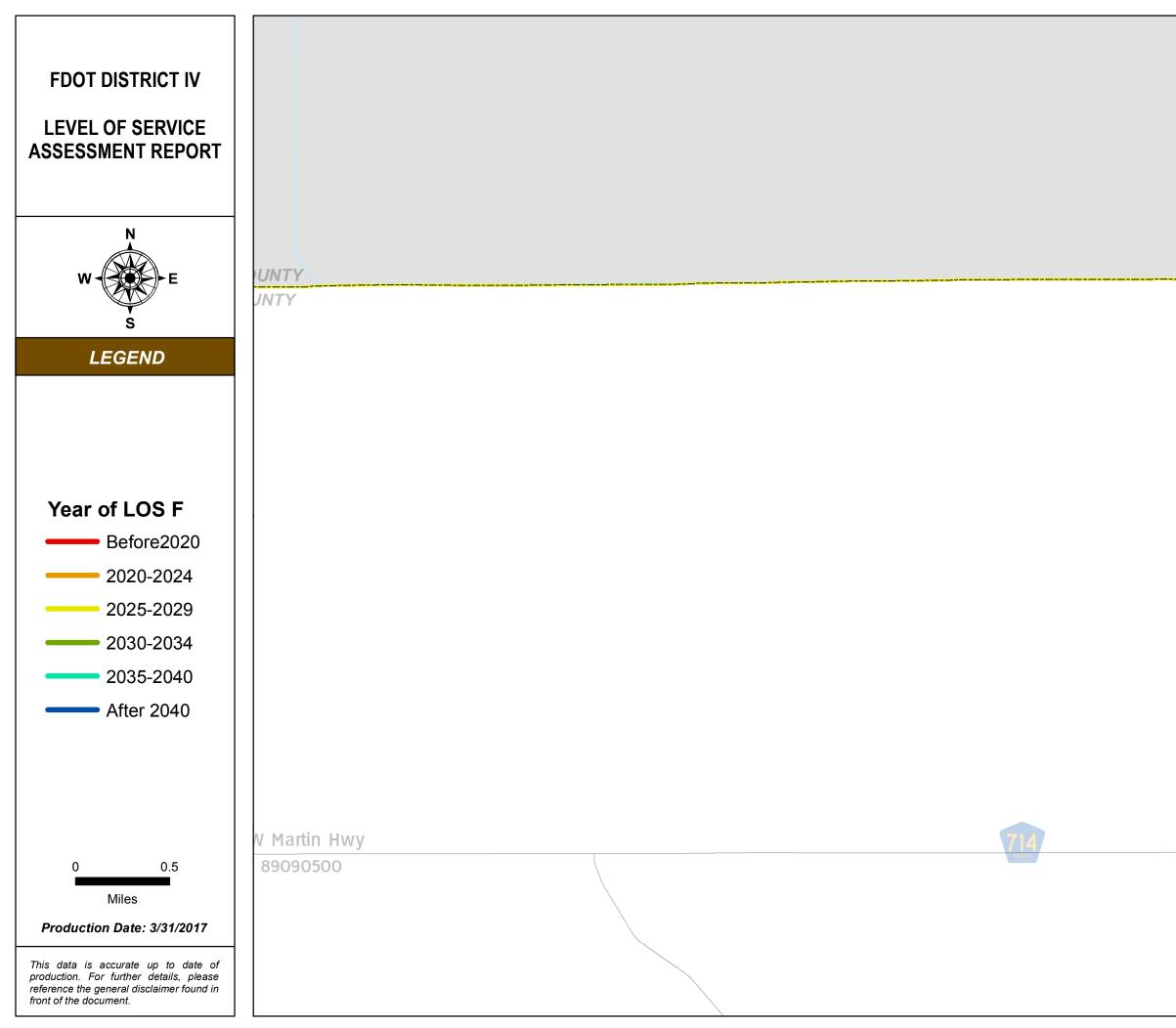




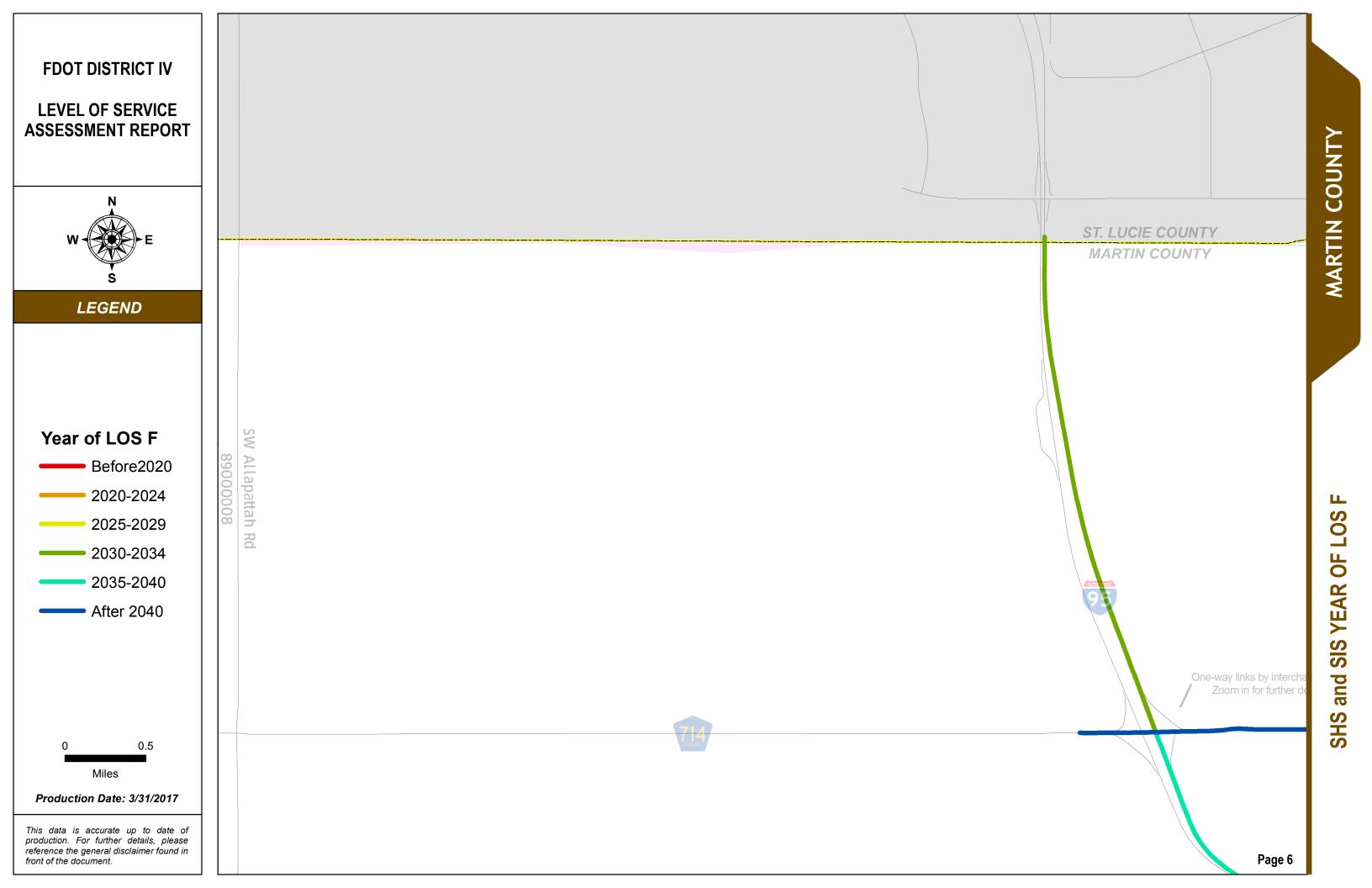
LL.

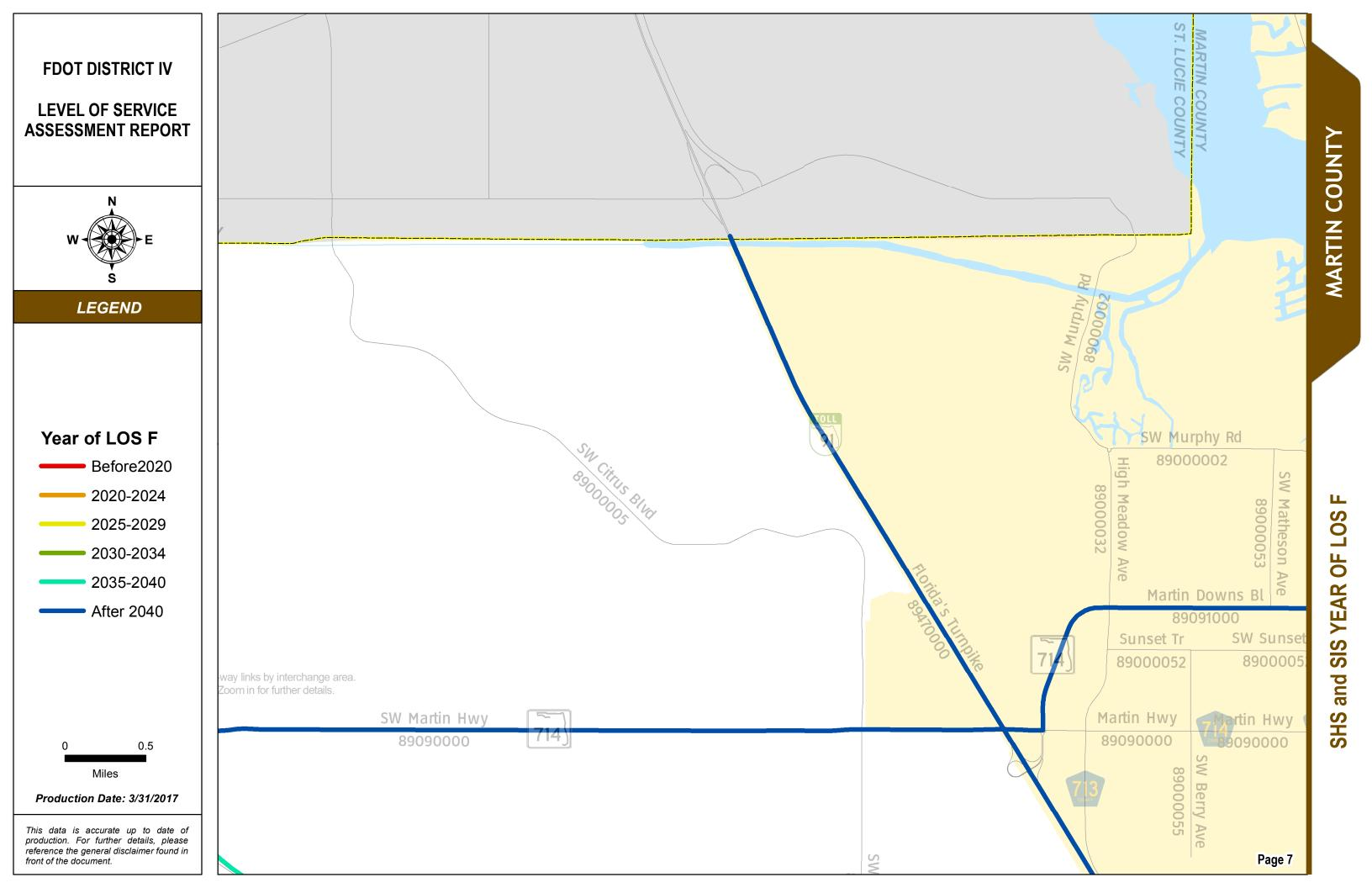
MARTIN COUNTY

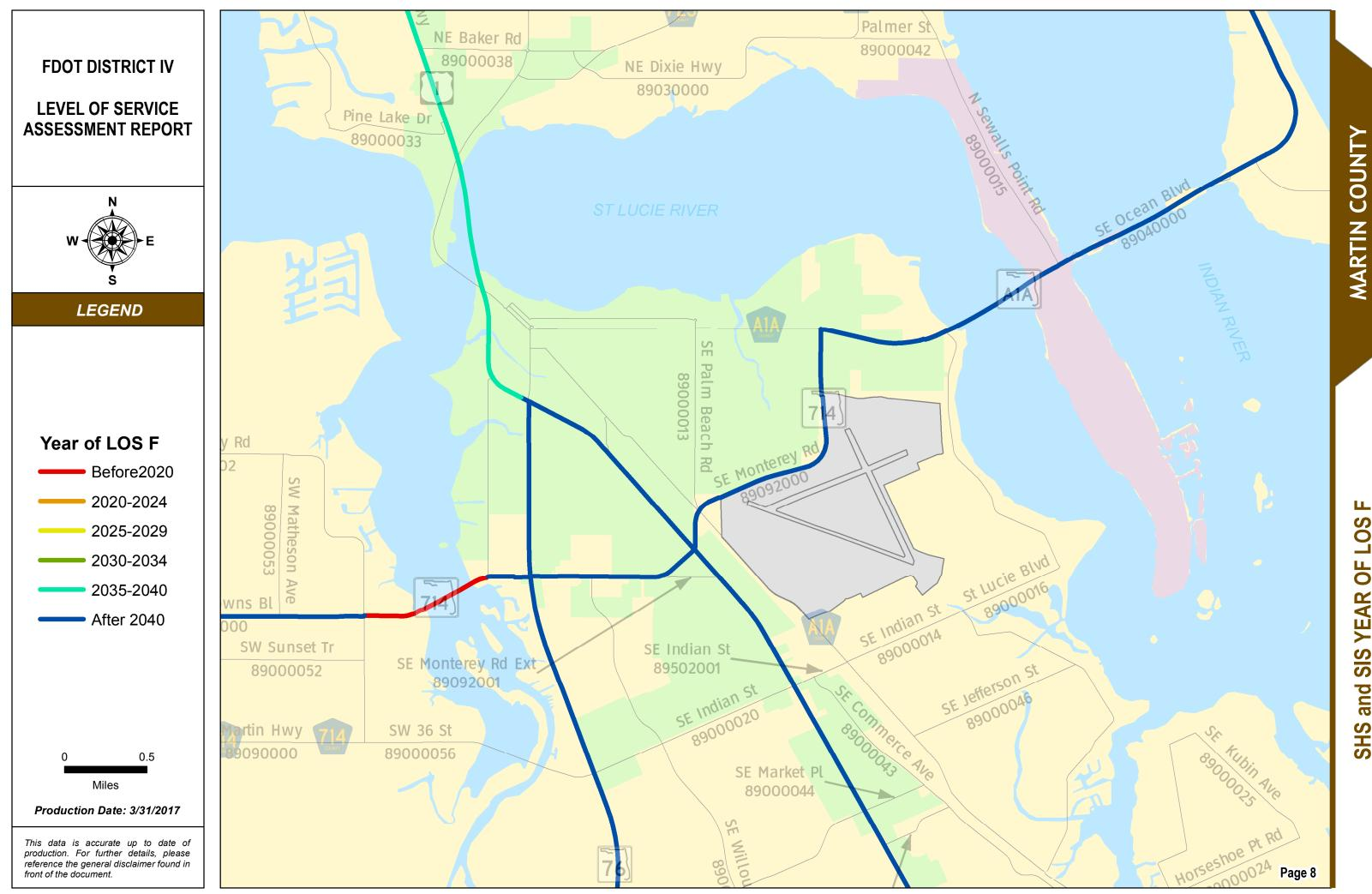
SW Martin Hwy 89090500



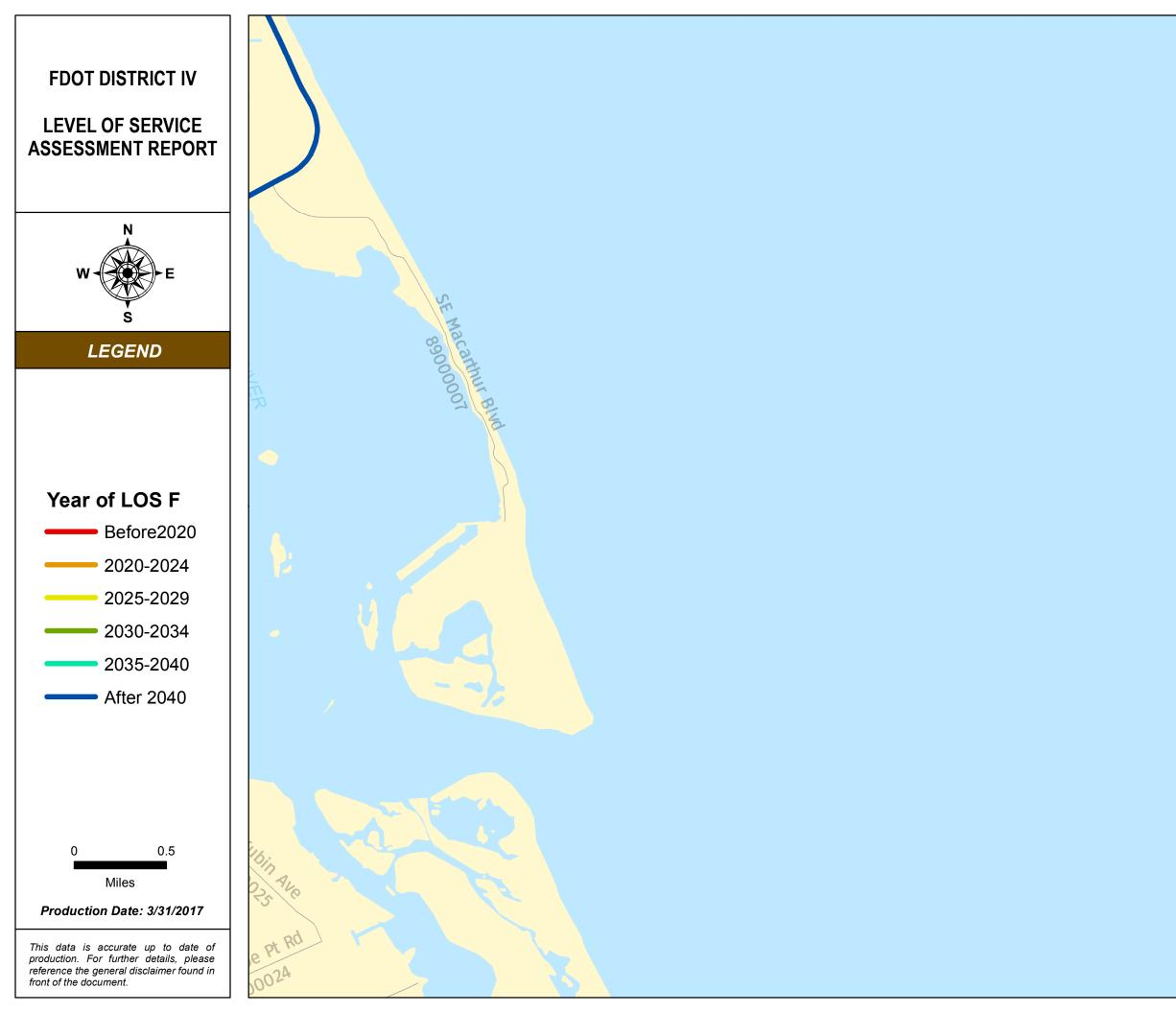
		ΜΑRTIN COUNTY
		MART
	SW Allapattah Rd	F LOS F
SW Martin Hwy		SHS and SIS YEAR OF LOS
89090500		SH
	Page 5	





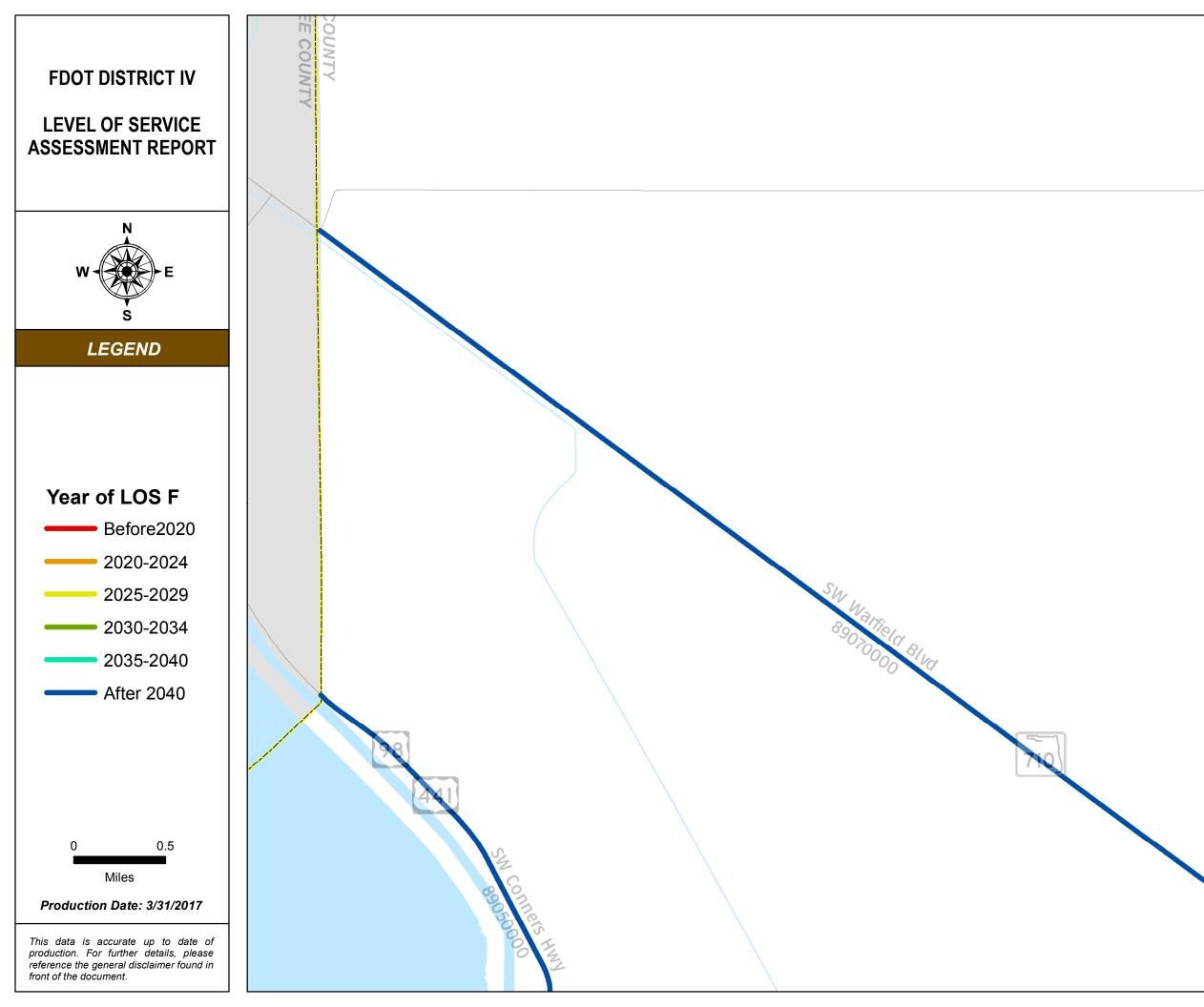


LL





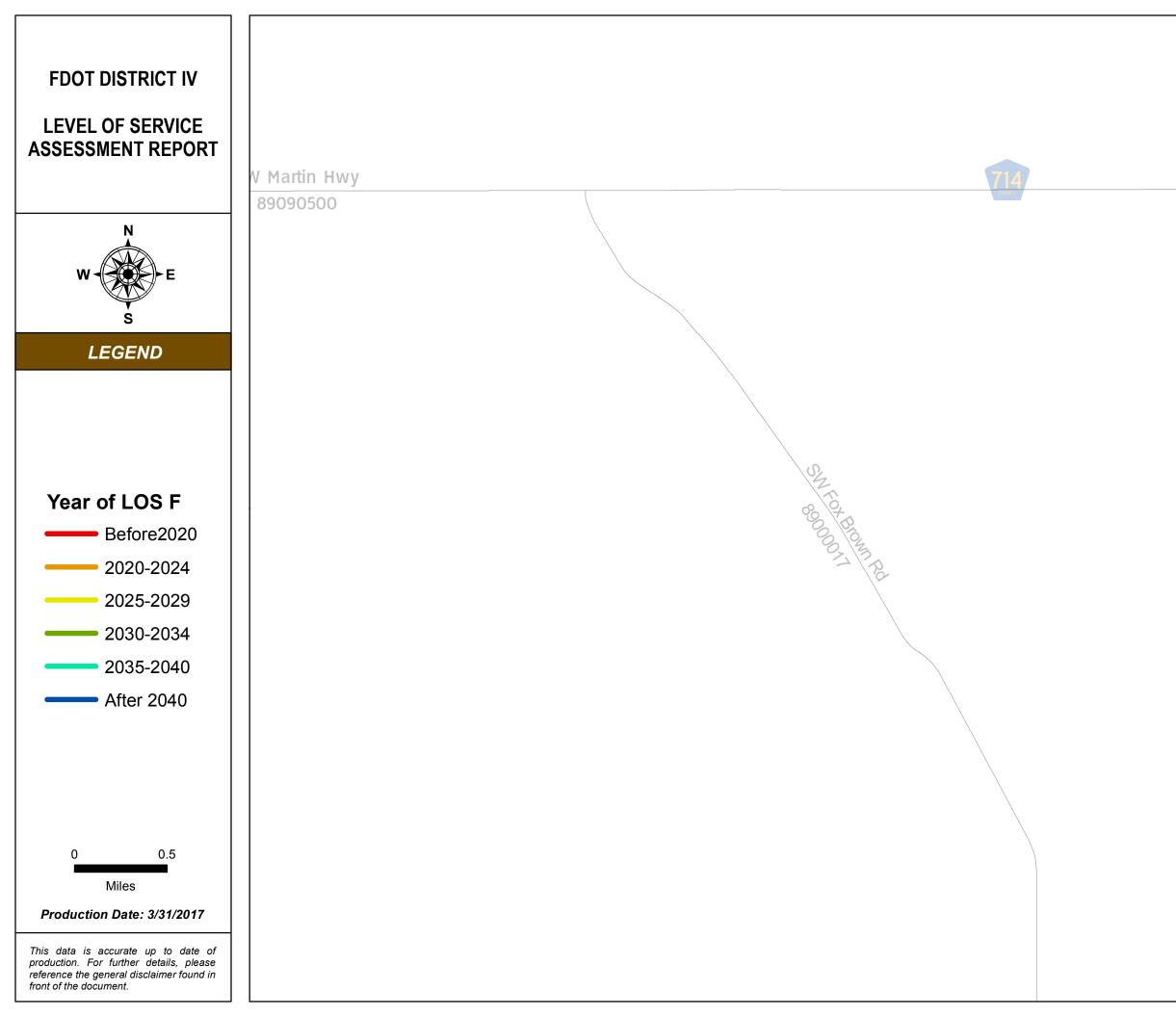
LL.




SW Martin Hwy 89090500

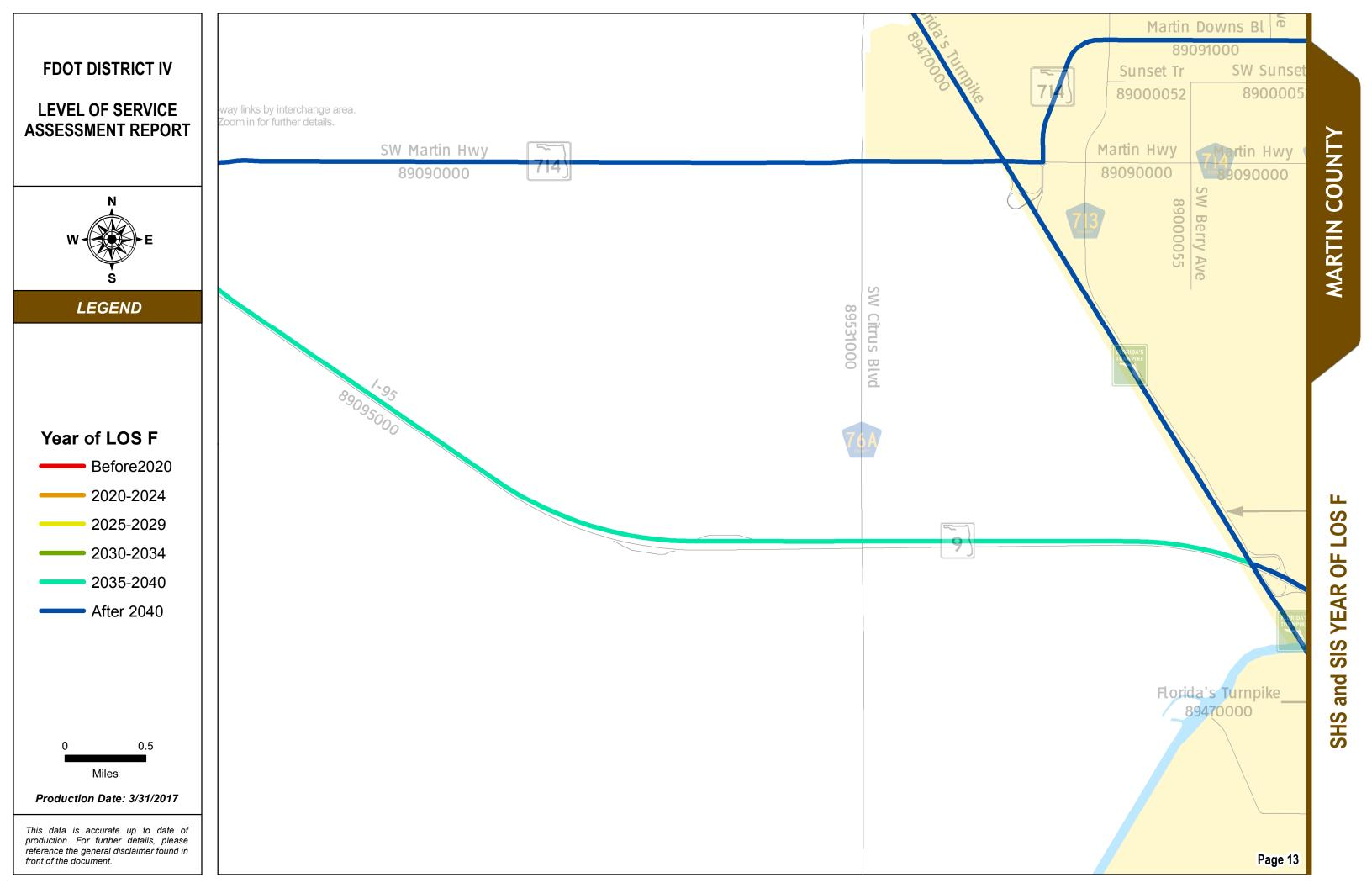
LL.

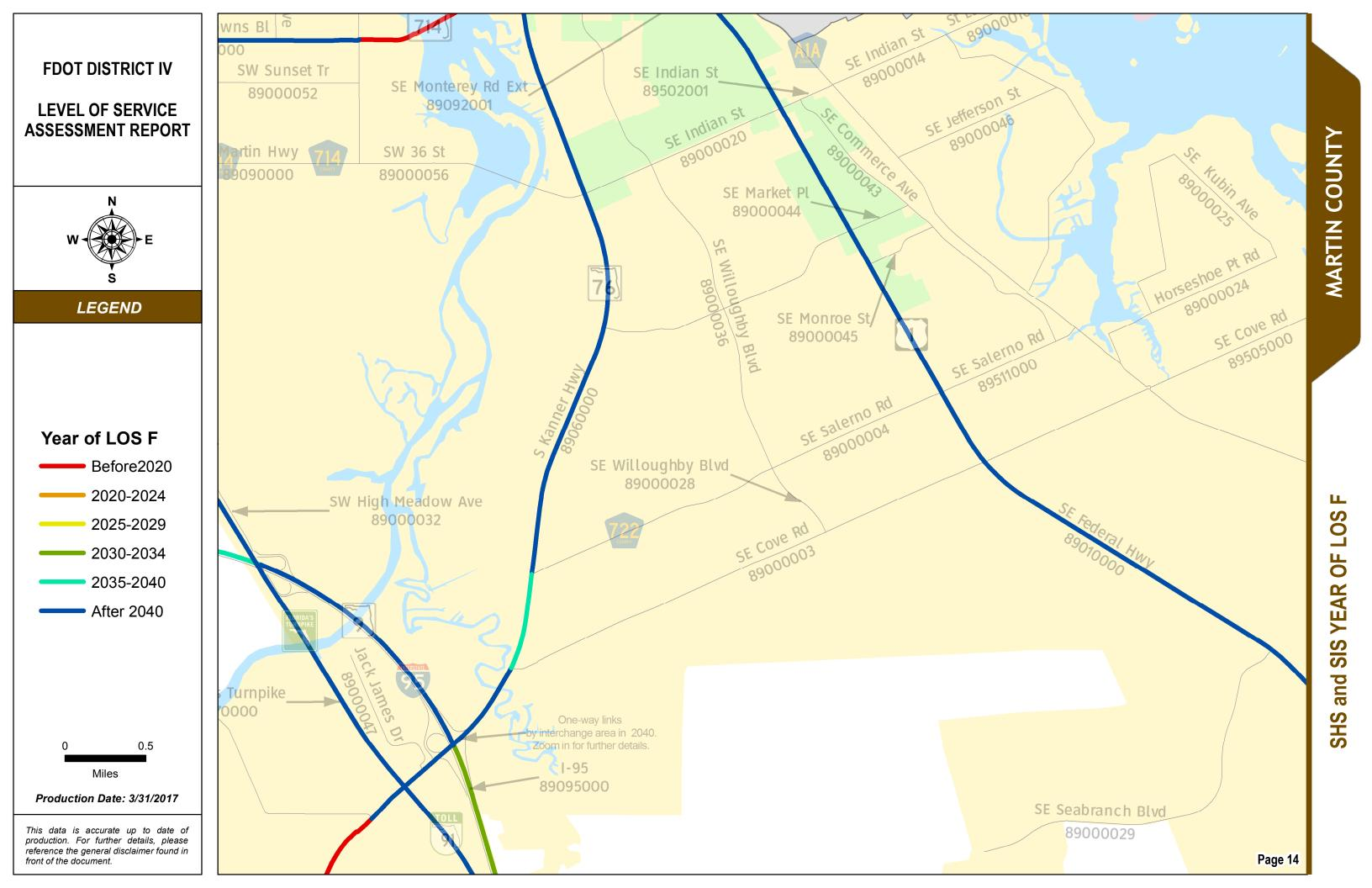
MARTIN COUNTY

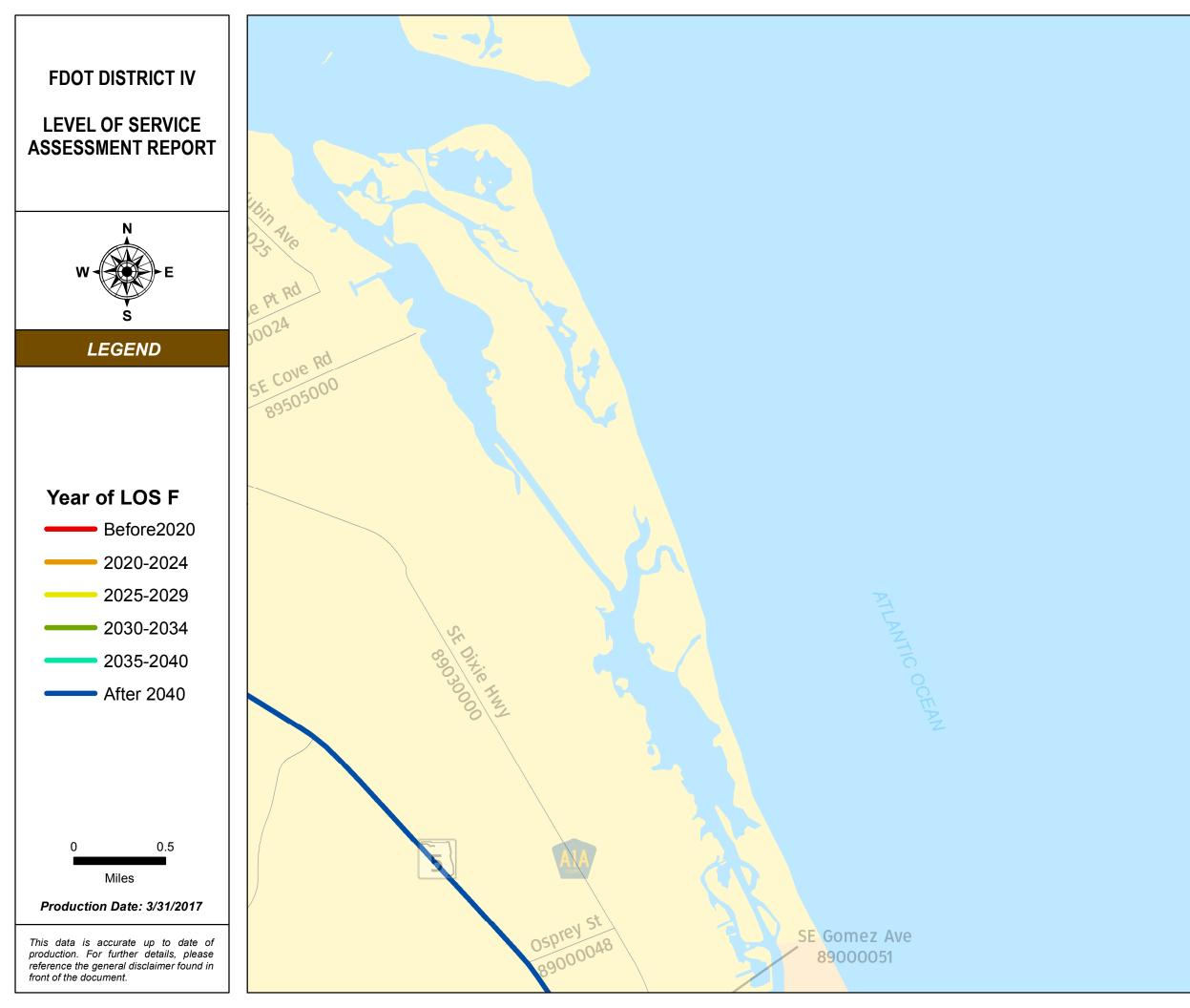


MARTIN COUNTY	SHS and SIS YEAR OF LOS F	
	SW Allapattah Rd	Page 11
SW Martin Hwy 89090500		



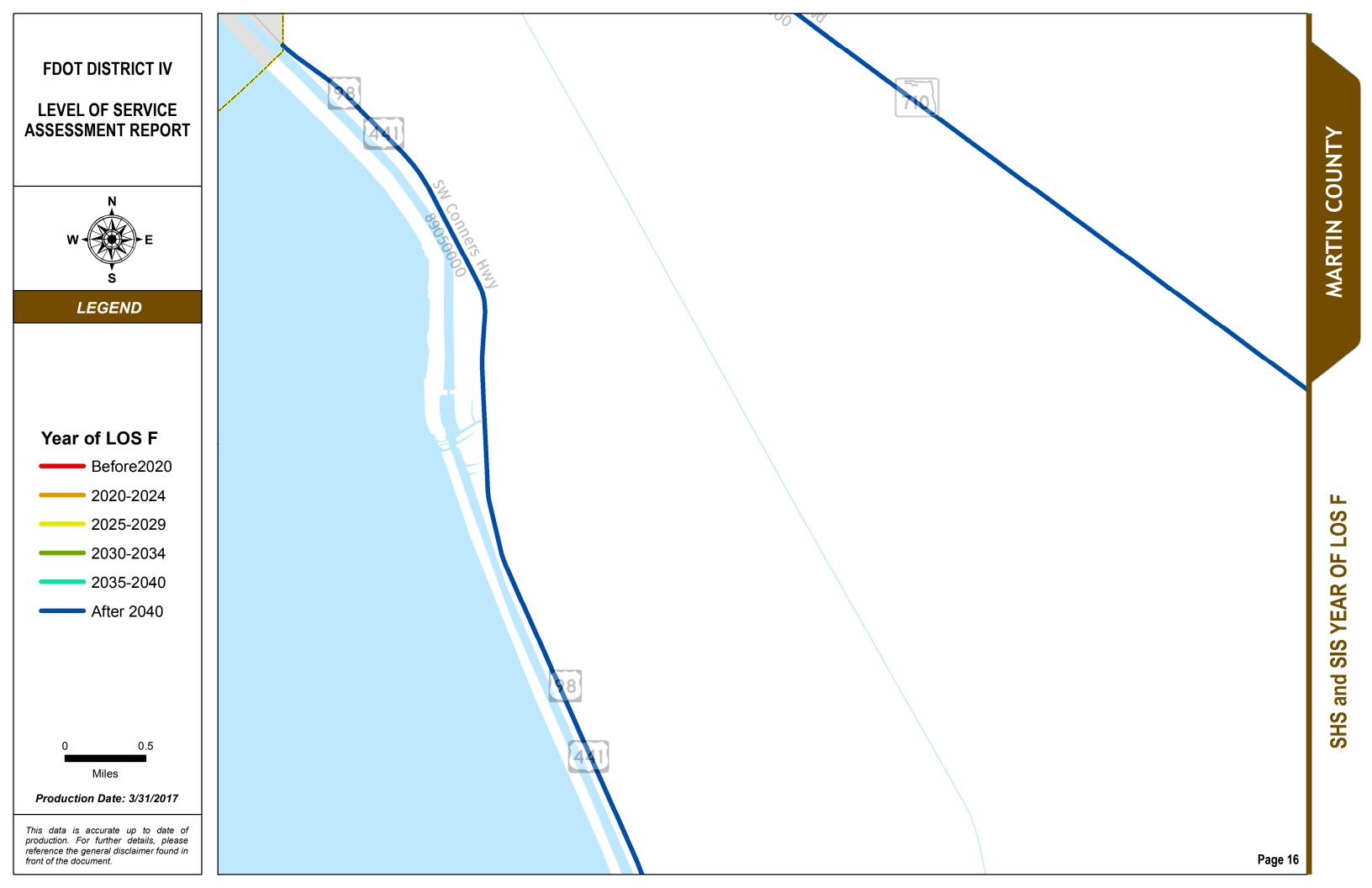


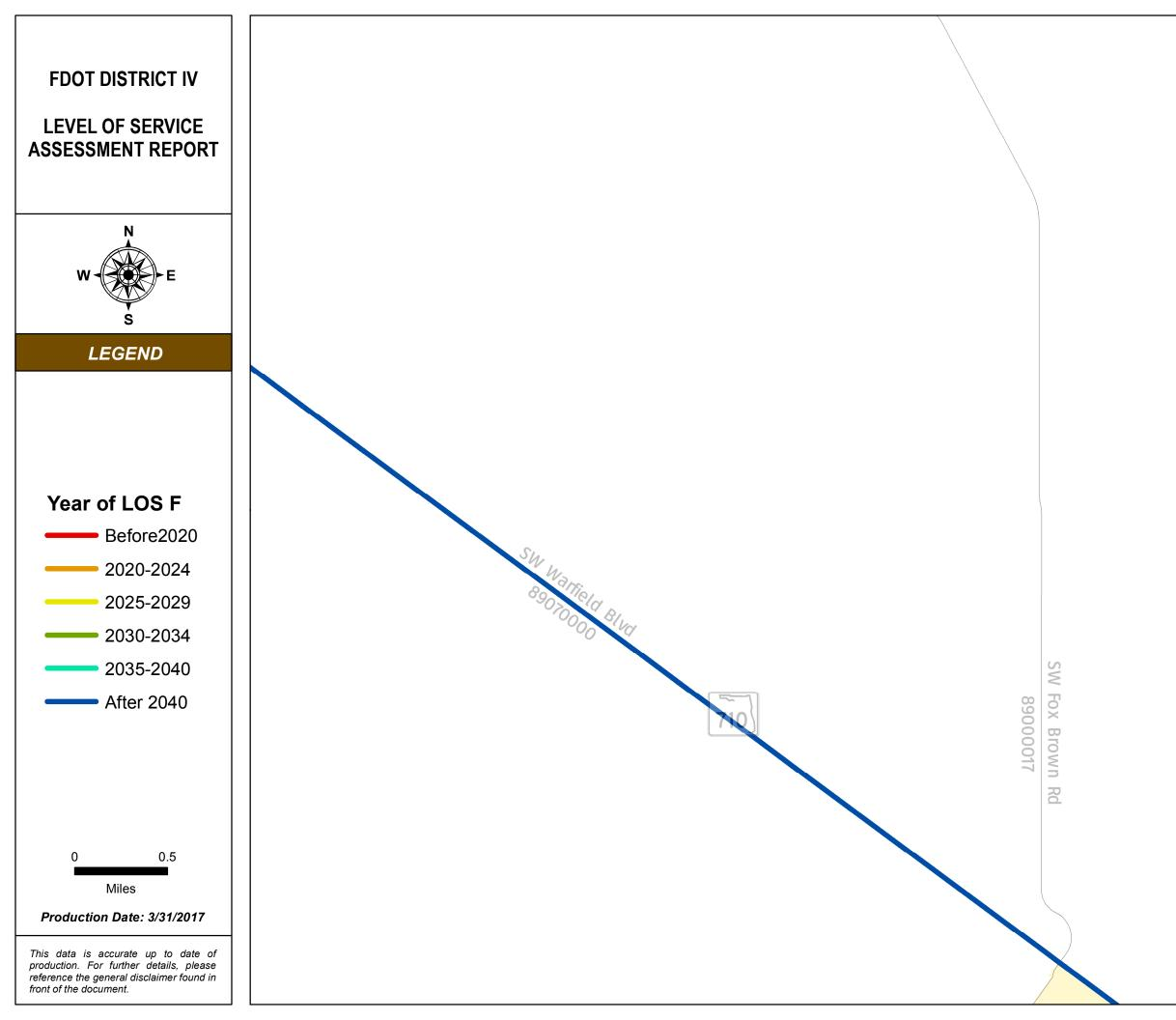


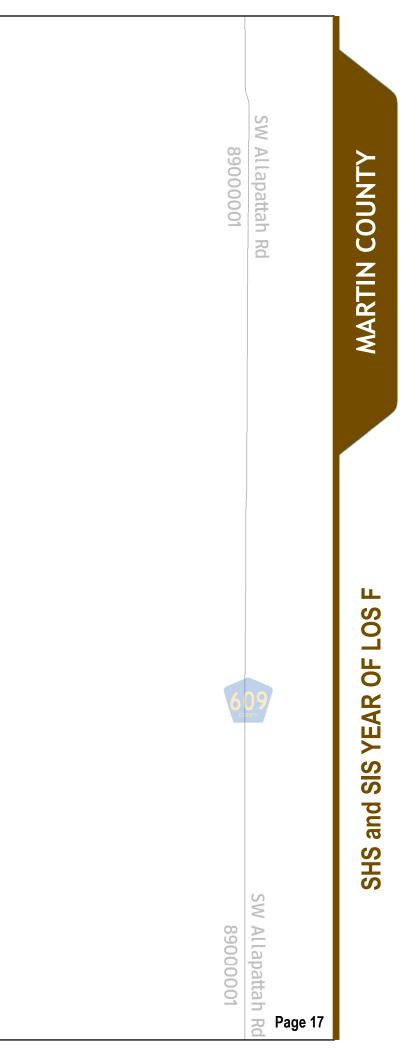


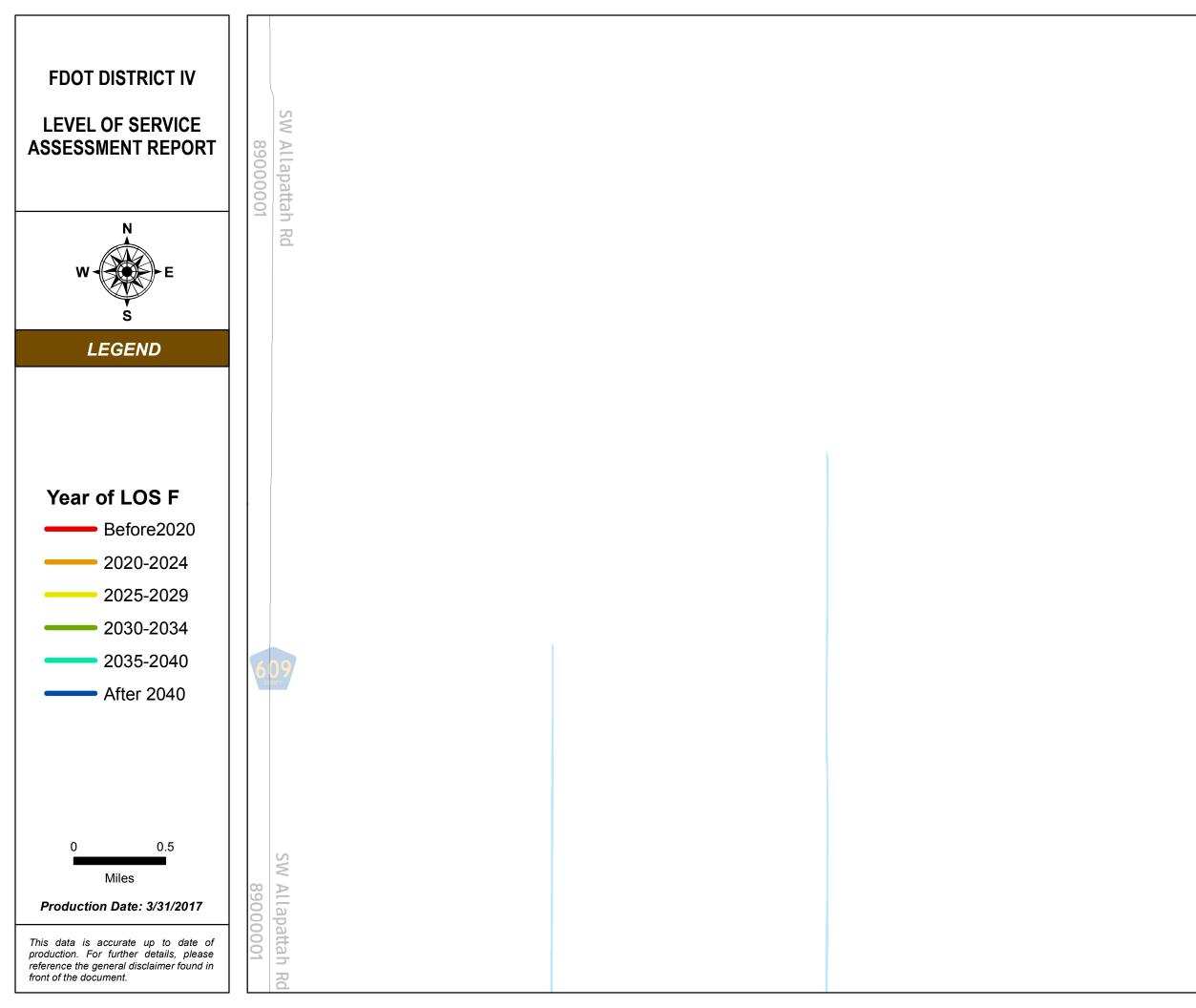


LL.

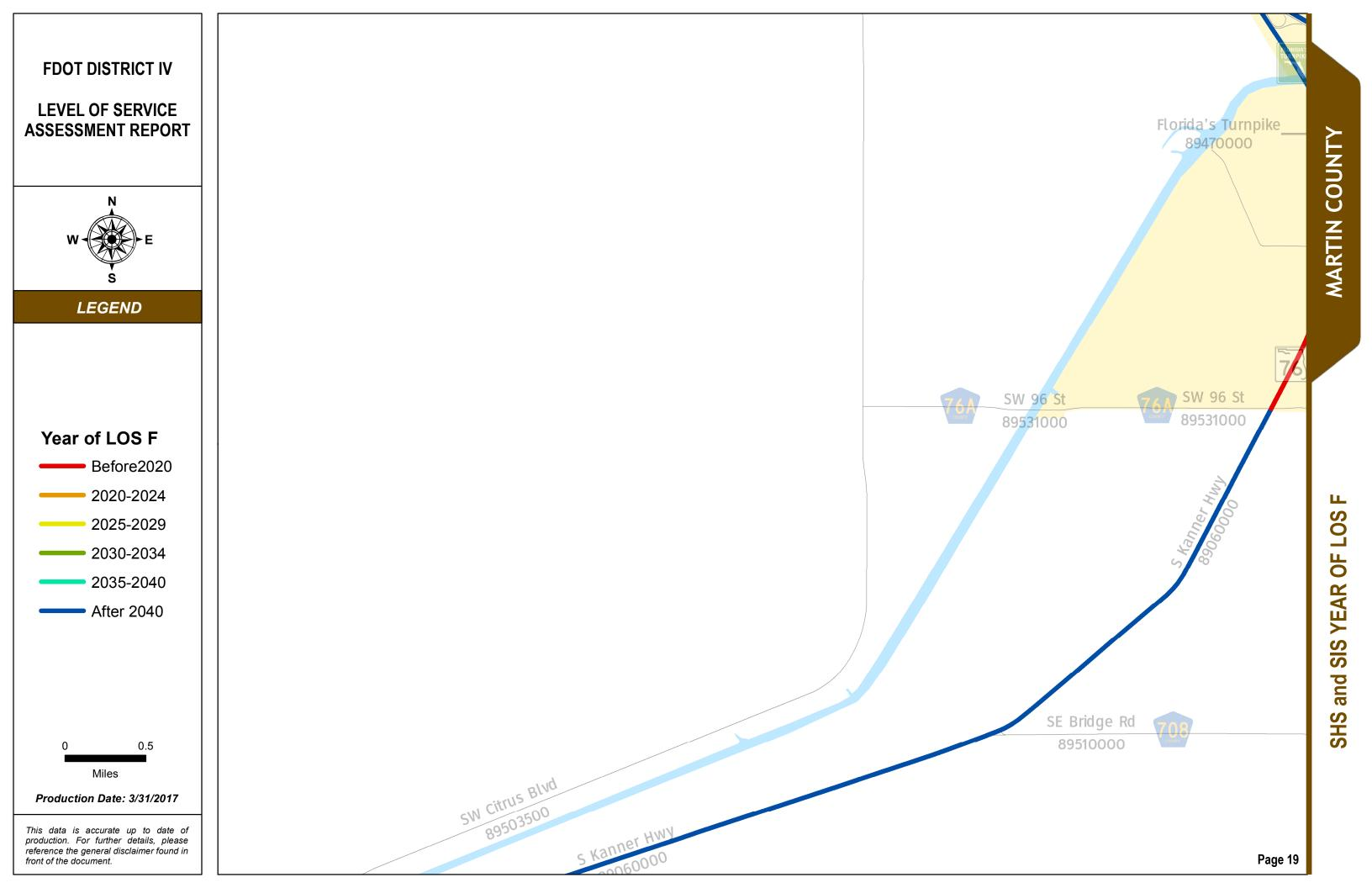


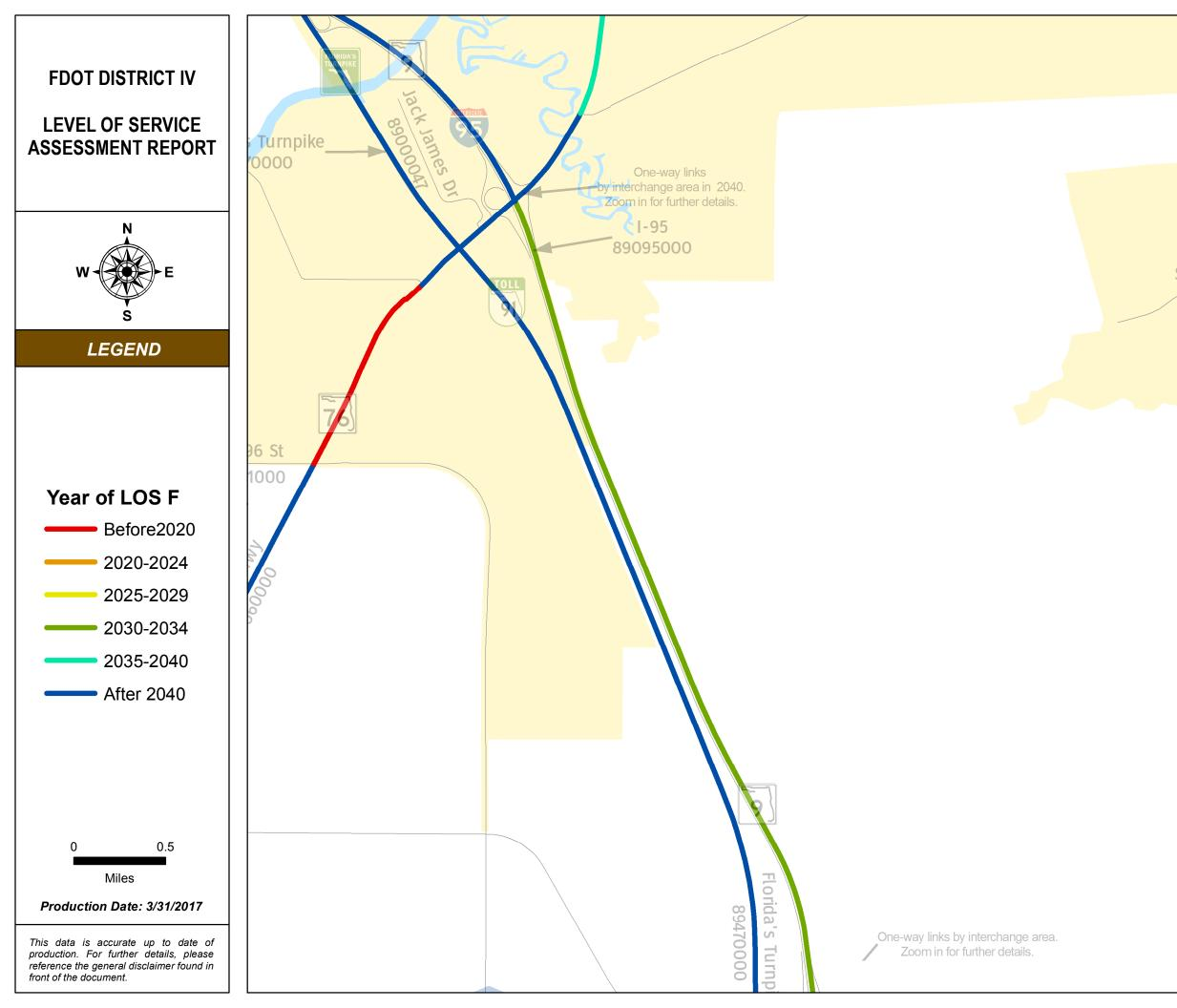








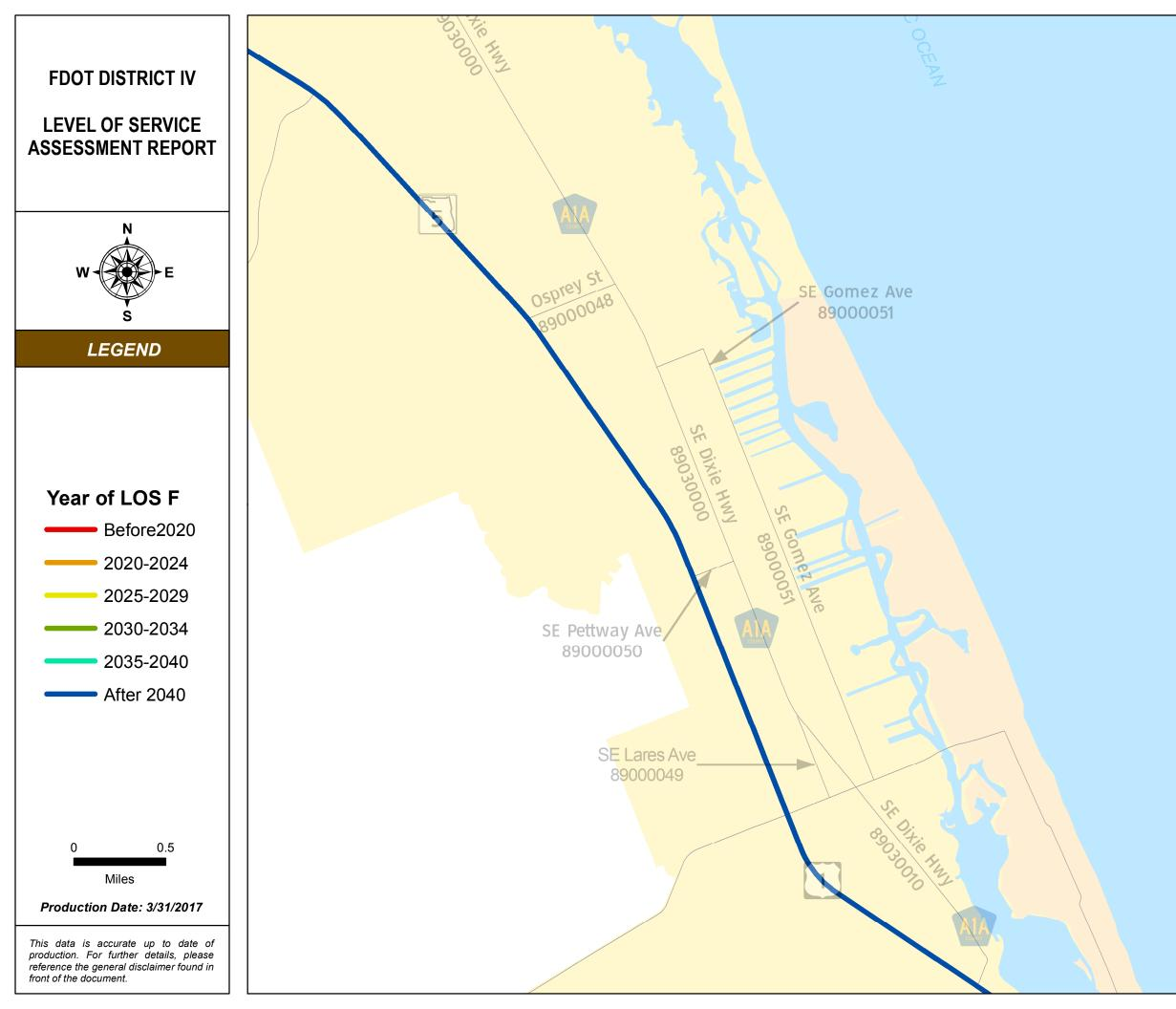




SE Seabranch Blvd 89000029

SHS and SIS YEAR OF LOS F

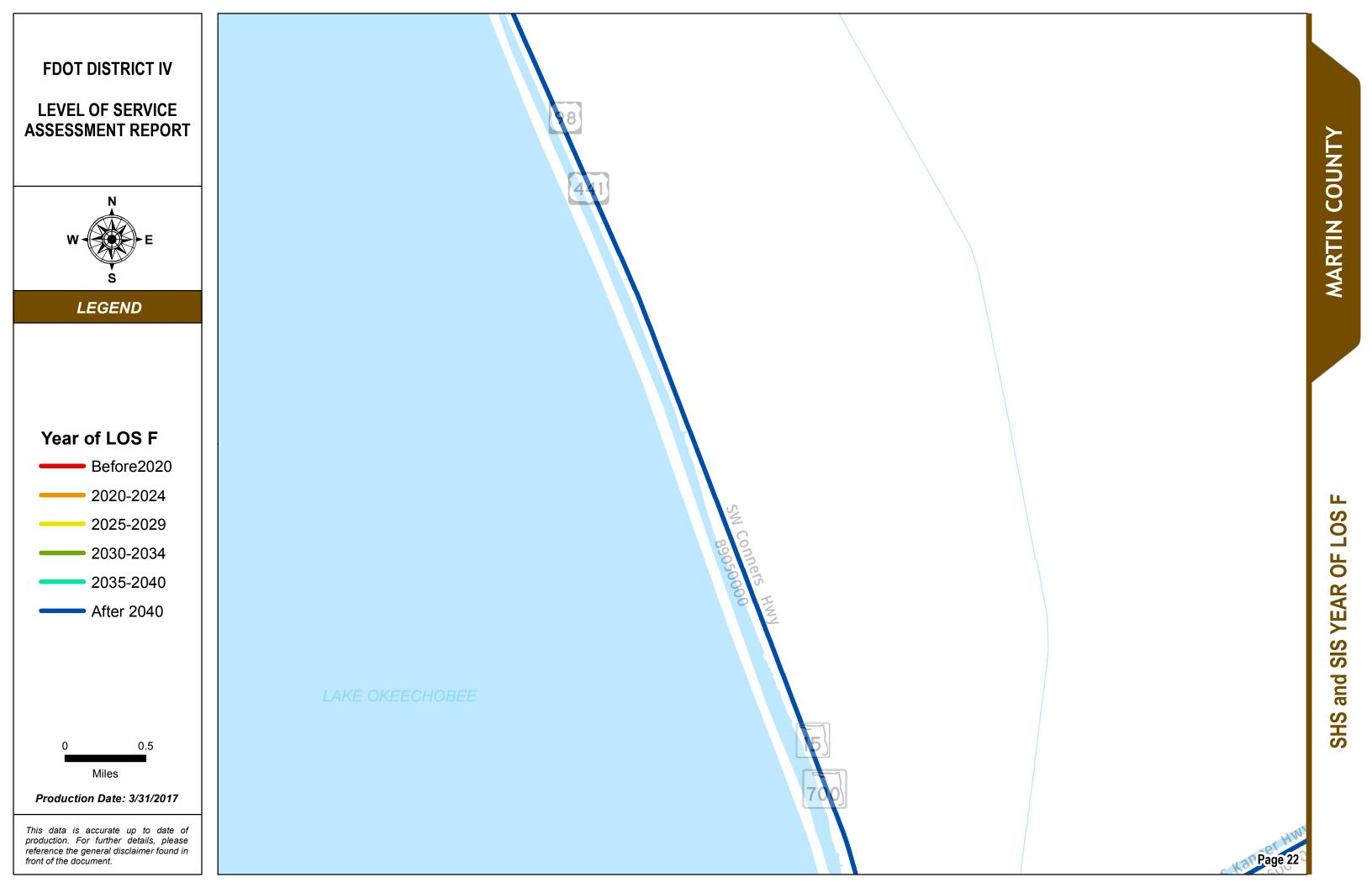
MARTIN COUNTY

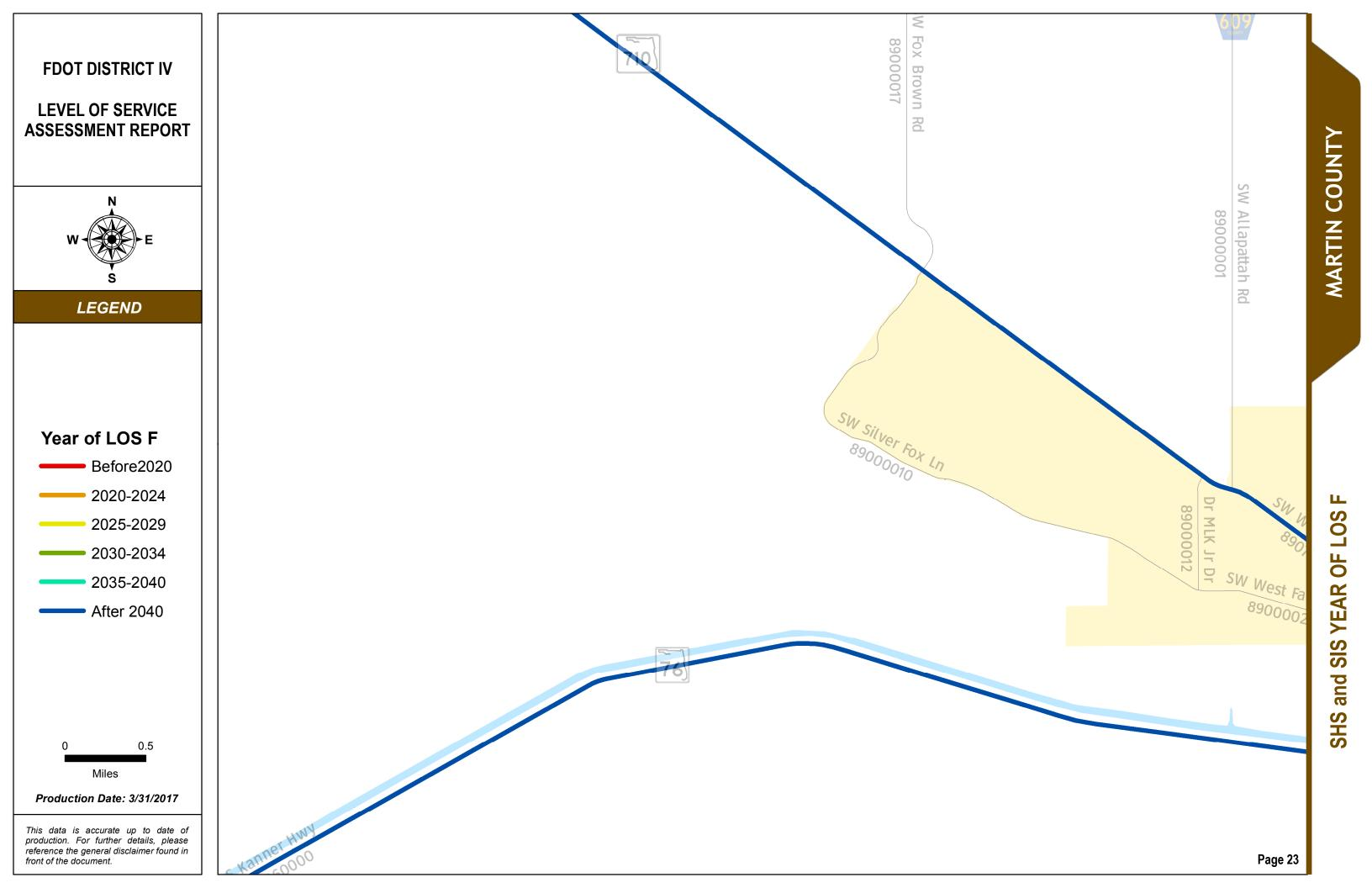


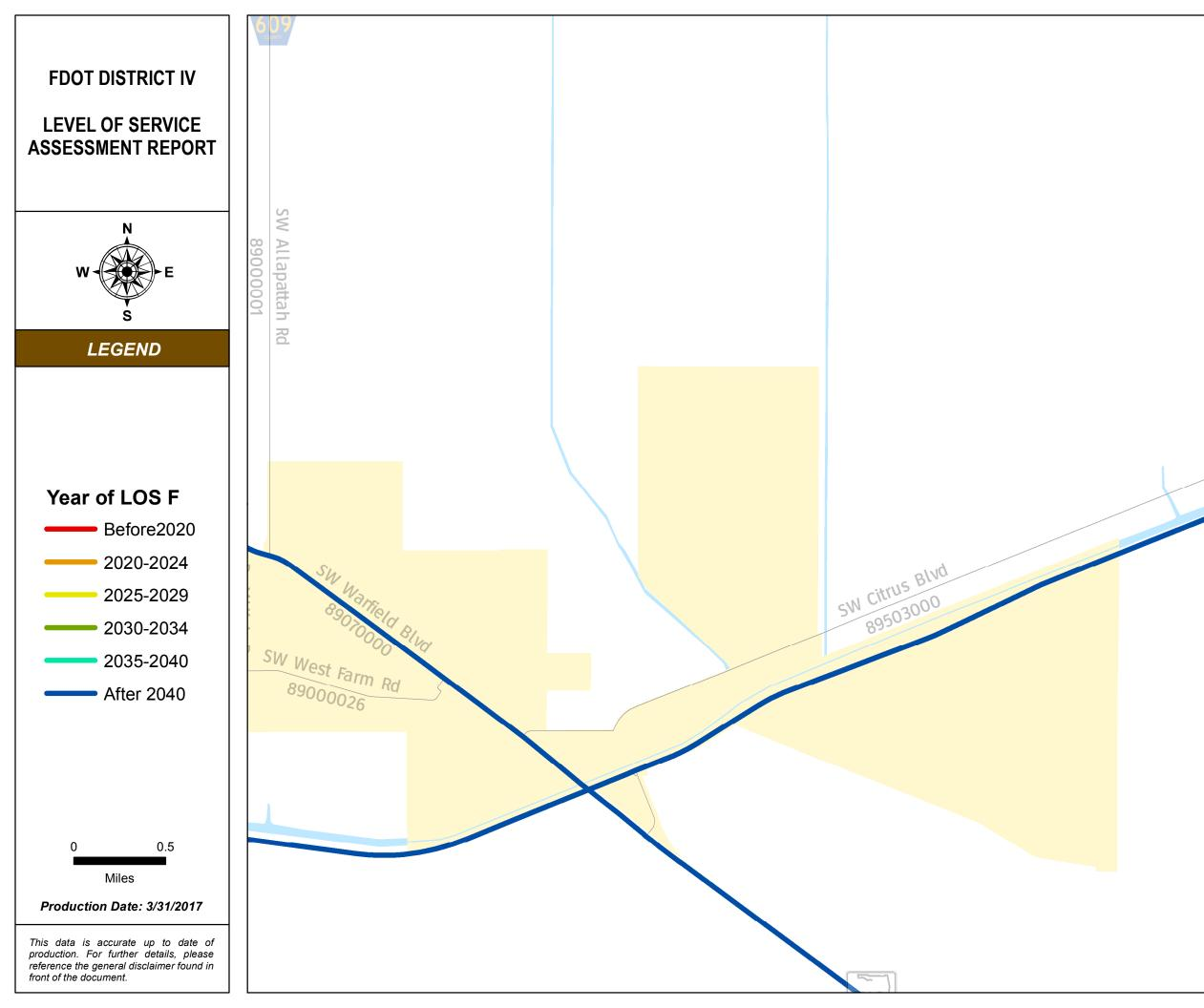


LL.






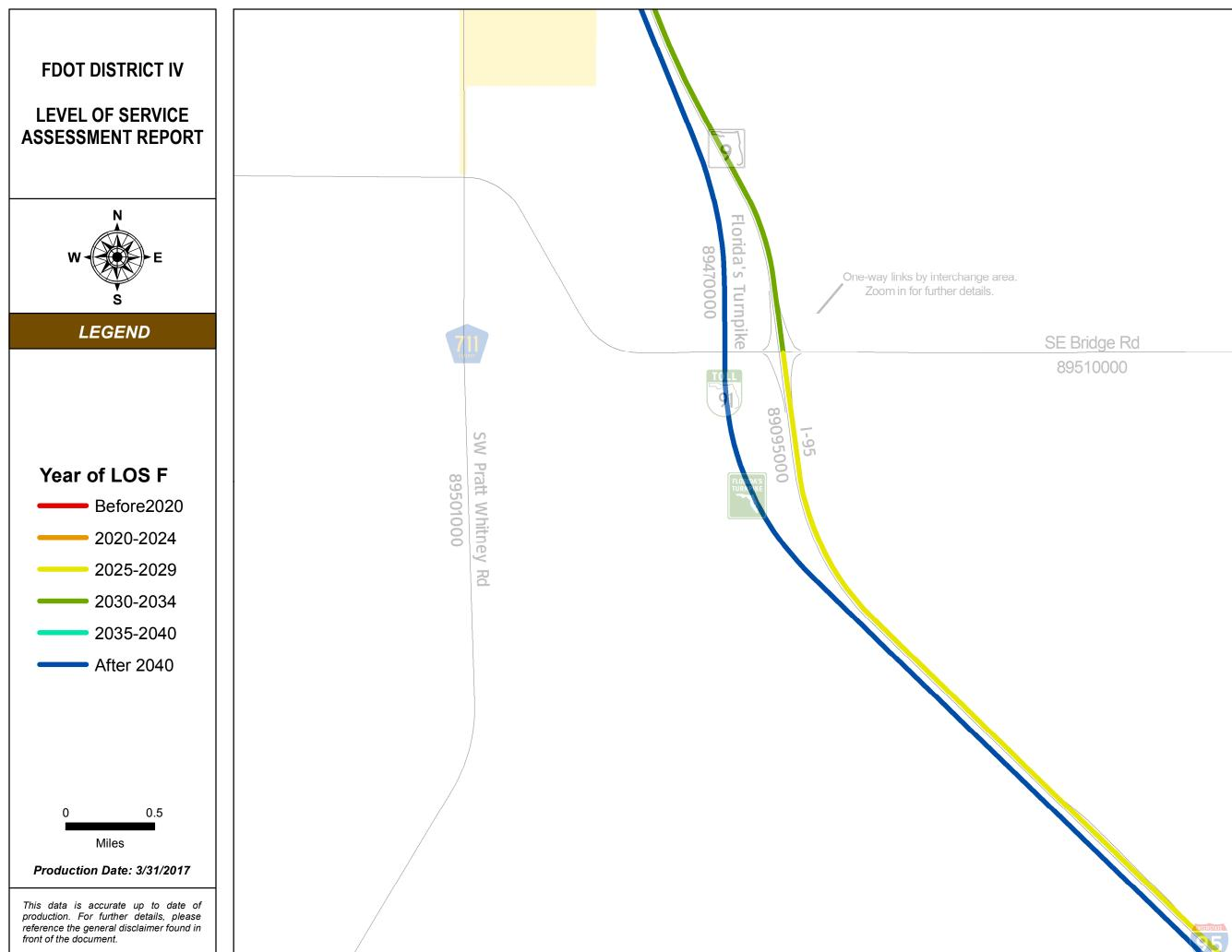








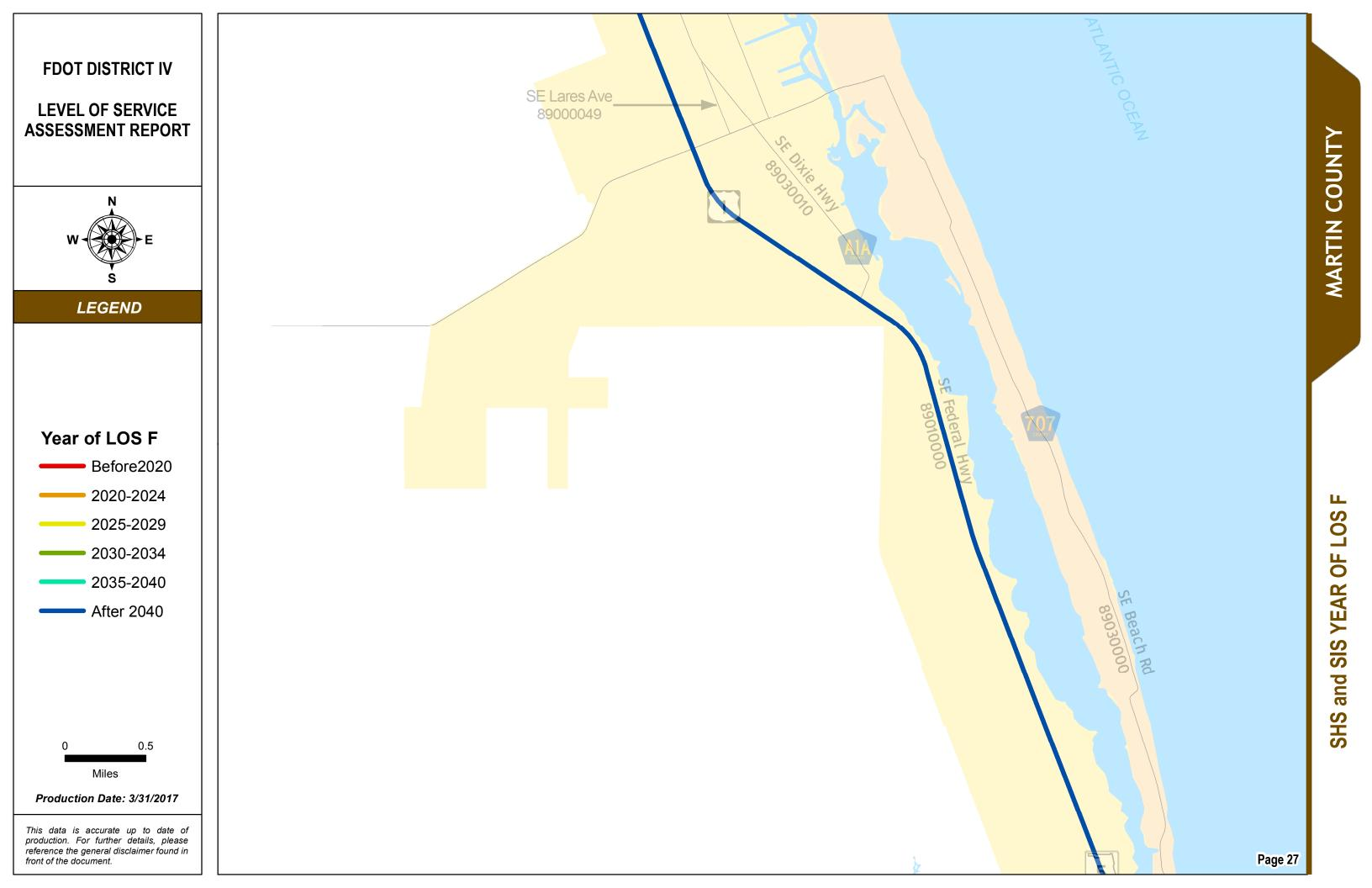
LL.

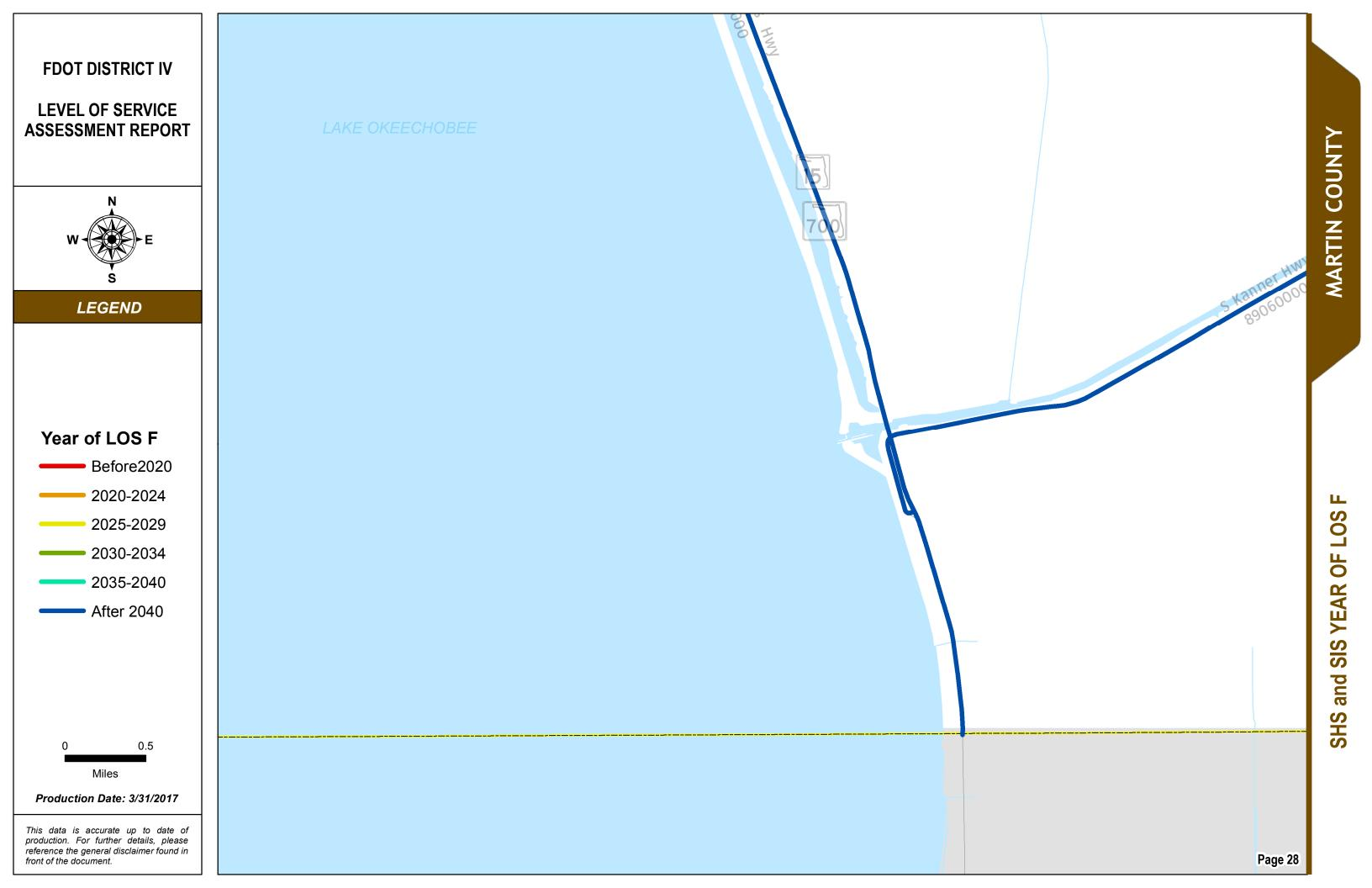


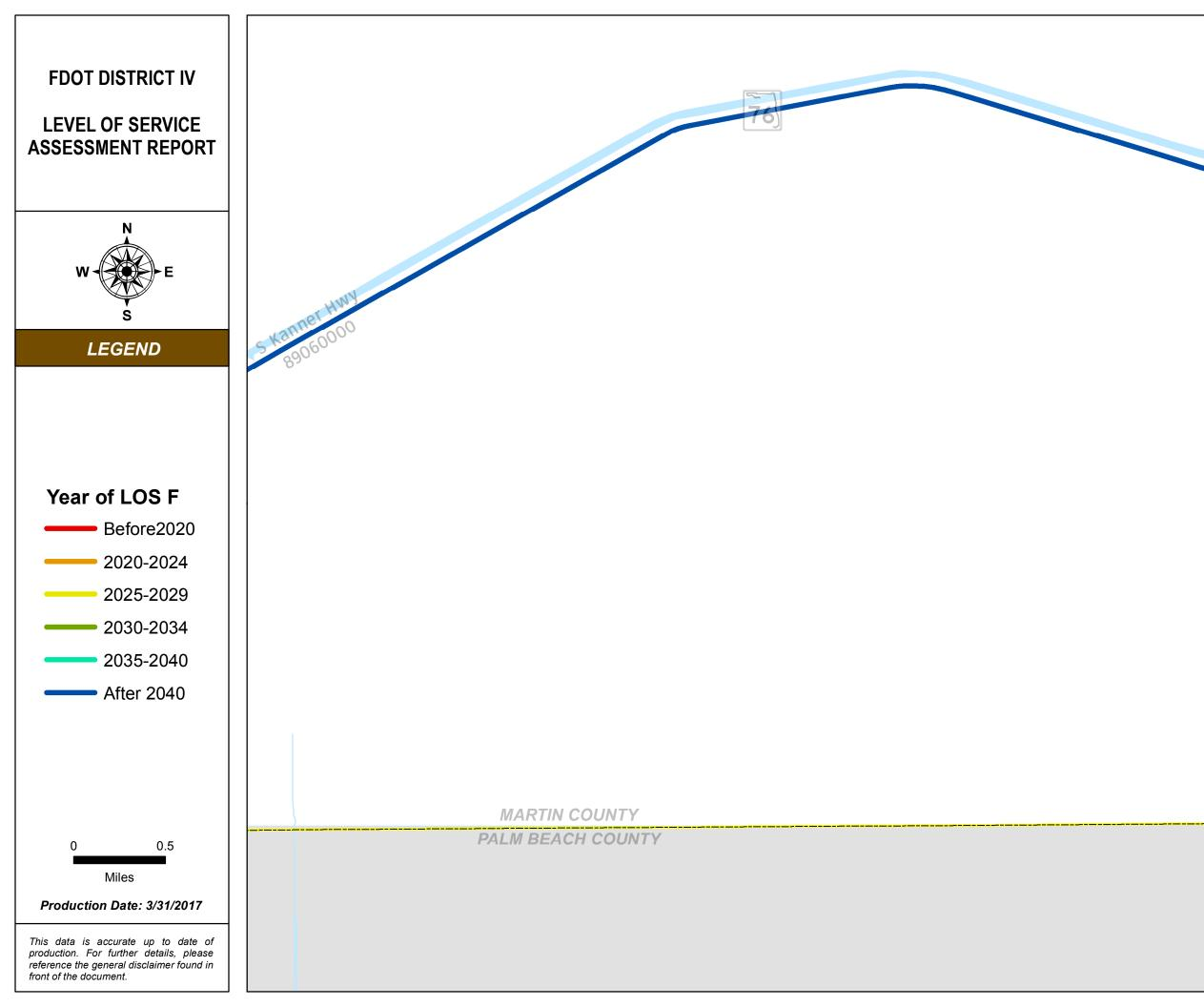


LL.





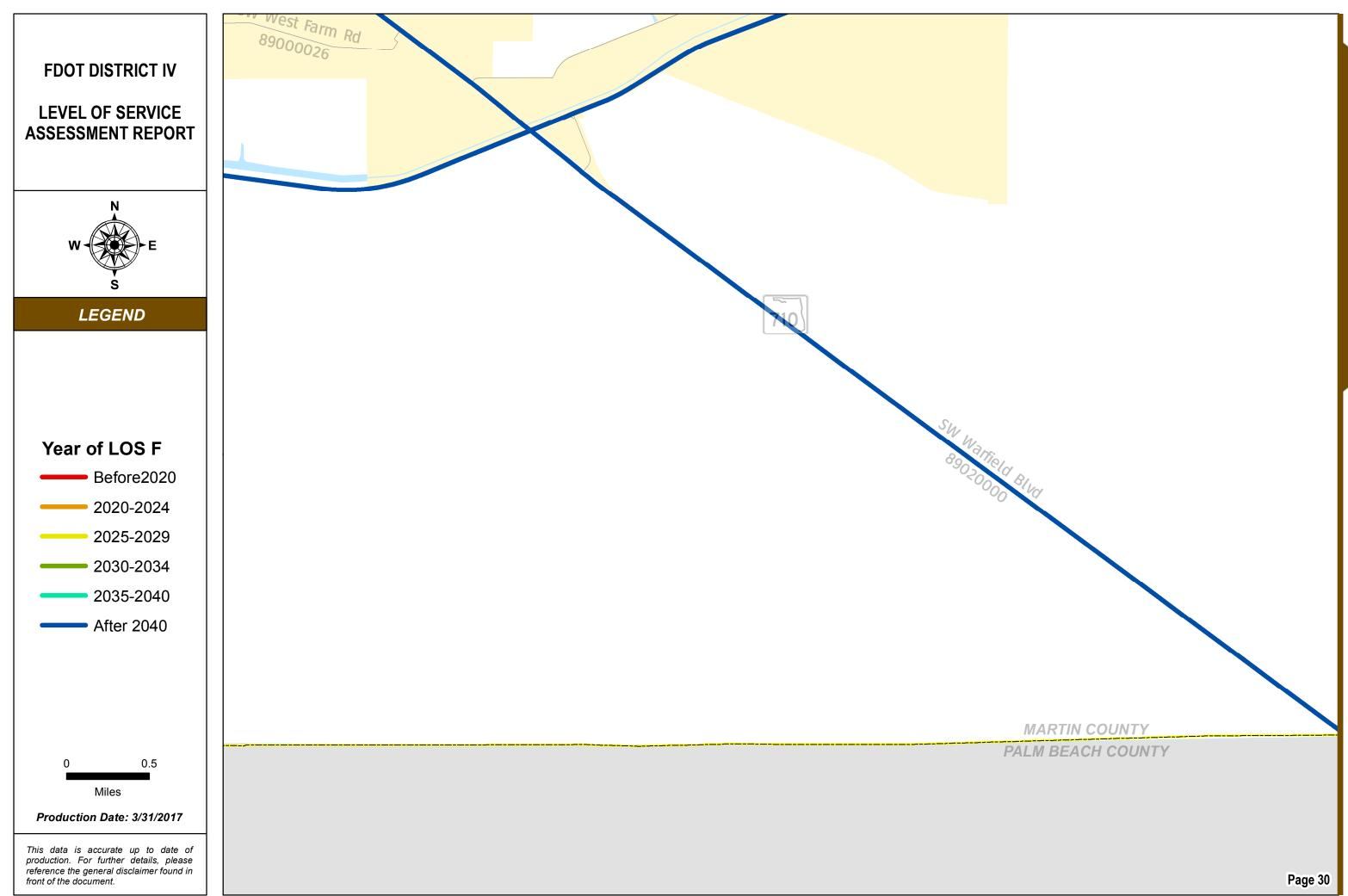






MARTIN COUNTY

SHS and SIS YEAR OF LOS F





LL.

